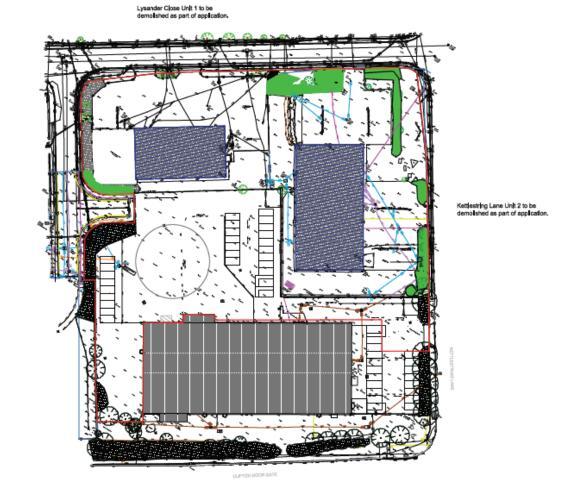


Area Planning Sub-Committee

20/00148/FULM
Unit 2 Kettlestring Lane and Unit 1 Lysander Close



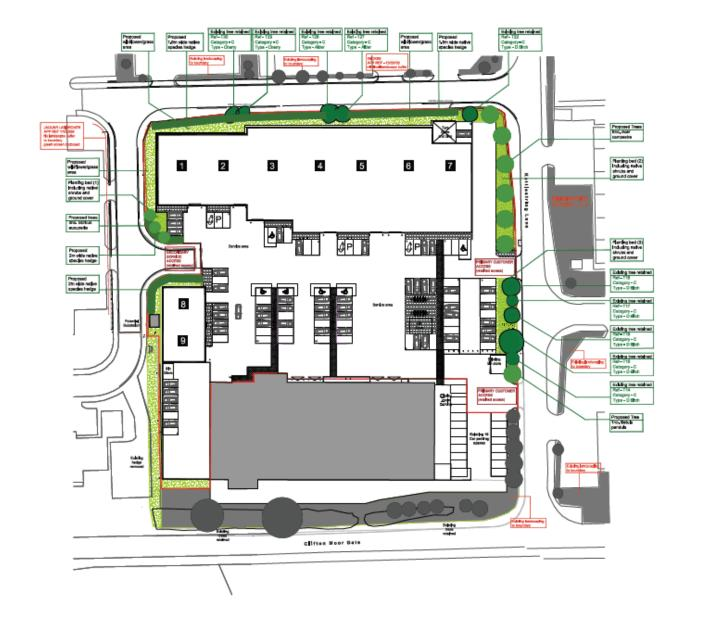
Existing Site Plan





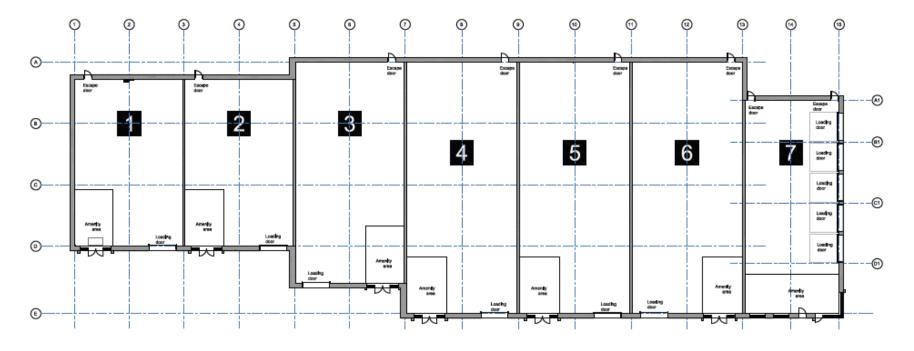


Proposed site plan





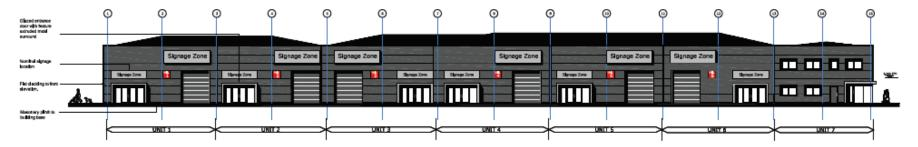
Floor Plans Units 1 - 7



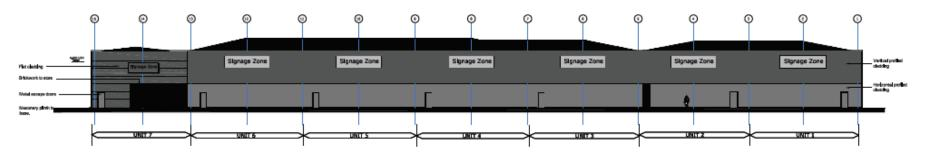


All the decoration stables within by the sections on all spice is any community. On existing the text that the stable of the sta

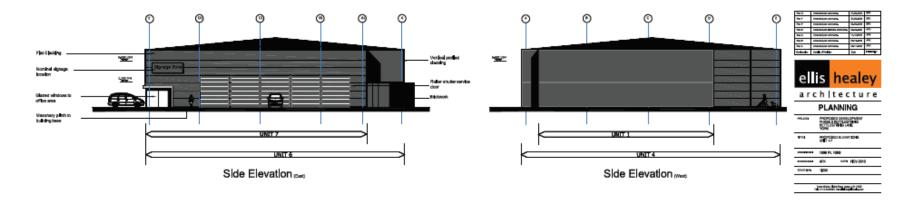
Elevations Units 1 - 7



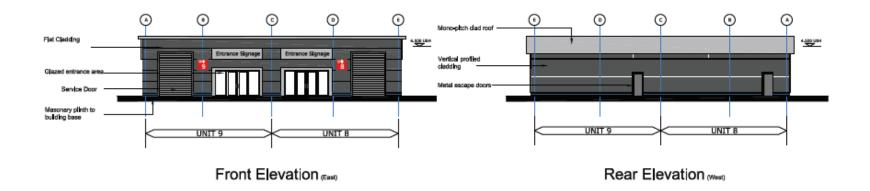
Front Elevation (5008)

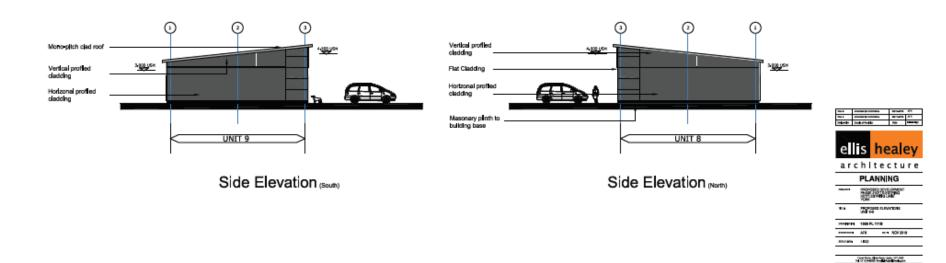


Rear Elevation



Elevations Units 8 - 9





"Google" Aerial Photo

